Alaska Smart Communities

Alaska Community Innovation Summit June 12, 2019

- Smart Community Characteristics
- > Alaska Smart Communities Forum

Agenda


- > Data Survey 2016
- > Challenges
- Fostering Smart Community Goals

- > Integrated data available for anyone
- Automating workflow to streamline processes
- > Leverage mobile devices
- > More useful information in more ways
- > Apps used across departments, agencies, organizations
- > Partnering to share data, costs, resources

What Characterizes Smart Communities















San Diego Ranks 2nd Nationally for Innovation in Government

National Organization Recognizes City for Utilizing Technology to Improve Services and Engage Residents

News Room

- <u>News Releases</u>
- 2018 News Releases
- 2017 News Releases
- 2016 News Releases
- 2015 News Releases
- 2014 News Releases
- ▼ <u>Videos</u>

CENTER FOR

GOVERNMEN

- 2015 Videos
- 2014 Videos
- Photo Gallery

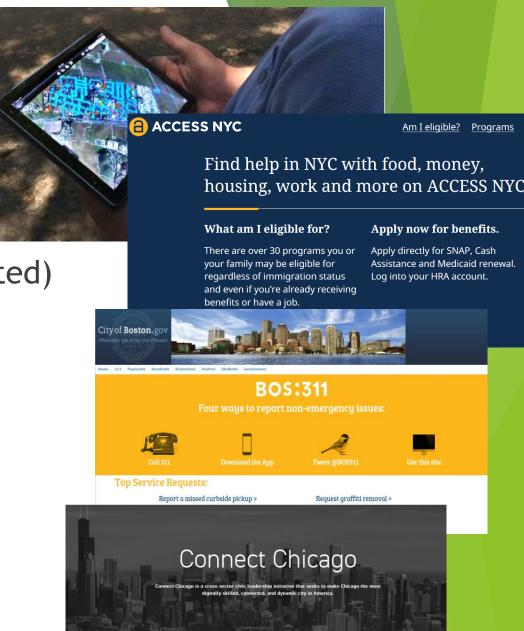
Smart Community Efforts

- > Rancho Cucamonga
 - Mobile apps
 - Distributed authoritative sources (federated)
- > New York**
 - "AccessNYC" network of social programs
 - Complete view of client across programs

Boston**

- "BOS:311" for service requests & issues
- "City Worker" for faster service response

** Source: "The Responsive City", Stephen Goldsmith and Susan Crawford, 2014.



Browse Trainings &	Come to our next Connect	Tell us your story
Toolkits	Chicago Meetup	Tweet about how access to the
Browse resources that will help	Join our dynamic community of	Internet and digital training has
you get trained and meet you	trainers, teachers, professionals,	impacted your life in Chicago.
personal technology goals.	and corporate partners.	#ConnectChicago
Read More	Read More	Read More

Smart Community Efforts

- Carver County, MN
 - Fiber network; 6 cities; one system
 - Shared resource support

> Pinellas County, FL

• 24 cities; one system; 150+ open data apps

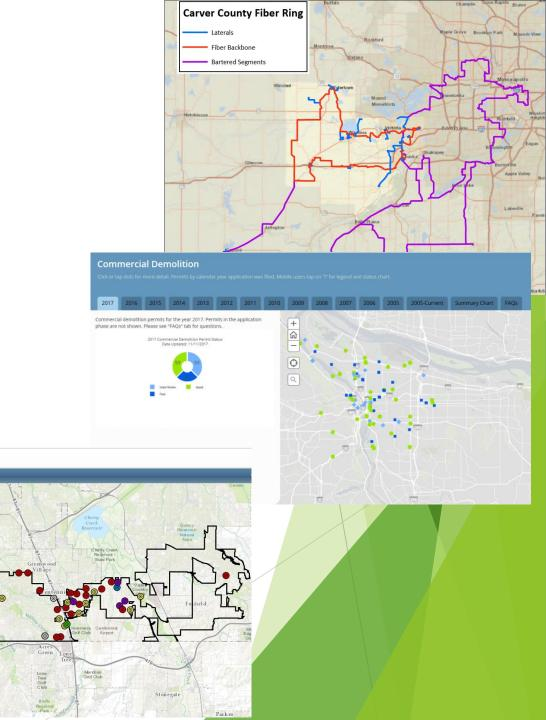
Land Use Case Map

Final Development Pla Final Plat Rezoning

Subdivision Redevelo Plan Under Construction

 \square

- Data sharing agreements
- > City of Portland, OR
 - Multi-dept platform
- State of Oregon
 - Statewide GIS platform
 - Multi-level sharing agmts



Pinellas County, FL - Field Ops Dashboard

(Beta) Field EOC Operations Dashboard

Road Blocks Agile Work Request Type Latest Calls **Field EOC Operations** 10.0 12.94% Palm Harbor #1594601 () Citeur Dork CONCRETE 3 TREES 19 NEED HIGH WATER SIGNS INSTALLED (PER KAREN) +2.35% 3.53% \mathbb{Z}^{1} GENERAL #1594598 (RODGERS, JOHN) MAINTENANCE 4 CITIZEN STATED COUNTY CAME OUT TWICE AND 4.71% ADVISED PIPE CORRODING UNDER YARD AND Oldsmar SHOULD BE RE-LINED. NOW HOLE IS GETTING n BIGGER NEAR DRIVEWAY AND INTEGRITY OF To Duneding DRIVEWAY IS A FACTOR. THE PIPE GOES INTO JOE'S DRAINAGE CLEAN Co _ CREEK, CITIZEN STATED EMERGENCY DUE TO 10 DRIVEWAY IMPACTED SOON. 75.29% Safety Harbor Clearwater #1594597 (SCF 2857840) Road Closures Work Requests by Inspector Beach WATER FROM THE DRAINAGE DITCH BEHIND CALAIS Clearwater IS OVERFLOWING ONTO TOWN APARTMENTS 60 HEDDEN, а н PROPERTY, WITH CONTINUED RAIN OUR CAROL DOWNSTAIRS UNITS WILL SOON FLOOD, MAYBE GRIGGS, CHRIS PRIVATE, BUT SAW DRAINAGE PIPES ON MAP HINRICHS, Belleair 20 SR-DAVE #1594596 (DEFABBRIO, SUSAN) Belleais Belleai DERANZIO, Old Tampa Ba Larg Bead Bluffs THE DRAINAGES IN THE DEAD END ARE FILLED WITH DAVID FLOWERS, GARBAGE AND NOW THE STREET IS FLOODED! Mahpoint Feather Sound FRED Harbor Bluffs COUNCILL. #1594595 (COLEMAN, TAMMY) GARY VINCENT, DRAINAGE ISSUE AS STORM DRAINS ARE NO JON DRAINING POSSIBLY CLOGGED & THIS IS BOTH BALLARD. 19 HE NORTH & SOUTH ENDS OF THE ROADWAY KAREN (WATER IS KNEE DEEP TAYLOR, Road Detours S BOB Indian Pinellas Park #1594593 (KENDALL) Seminole Reding TREE FELL ON VACANT HOME POSSIBLY PRIVATE & Shores Work Requests Completed ON SUNDAY MORNING & YESTERDAY THE NEXT aneth City DOOR NEIGHBORS STARTING CUTTING IT UP & LEFT East Learnan Redington Beach ON ROW & NOW ITS BLOWN INTO THE ROADWAY & GENERAL IS BEING HIT BY VEHICLES & WORRIED ABOUT THE MAINTENANCE 4 Madeira Beach Sand STORM & WANTS REMOVED TREES Key 19 ROAD #1594592 (GORDON) St Petersburg MAINTENANCE 2 Treasure POT HOLE IN FRONT OF PROPERTY South DRAINAGE Island 20 Pasadena. CLEAN 10 City of Tampa, Esri, HERE, DeL. #1594591 (TIFFANY)

+ Add Widget

Save

Bryan -

Ö.

- > Alaska Geoportal (DNR)
- Mat-Su Open Data
- > Muni Open Data
- > Muni Geographic Data & Information Center
- > Alaska DCRA Community Information Portal
- > Alaska Energy Data Gateway
- > Alaska DOT ROW Application
- LinkAK Finding a Better Commute

Local Open Data Portals and Apps

DNR Open Data

THE GREAT STATE OF ALASKA Alaska Department of Natural Resources ArcGIS Online

Sign In



Administrative



Elevation



Mineral Activity



Recreational

Explore Data Categories



Classification





Natural Resource



State Surveys &



General Land Status



Infrastructure



Ownership



Water



Reference Grid

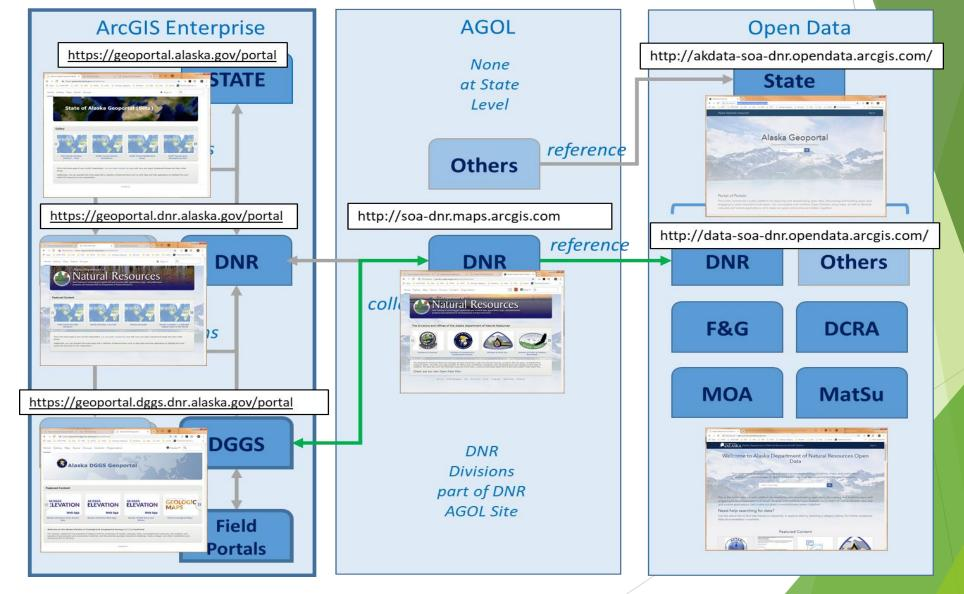


Land Activity



Physical Feature

Possible Statewide Network of Geoportals



Mat-Su Open Data

Matanuska-Susitna Borough

Explore Our Data

You can search, browse by category, or browse the entire catalog. This data can be used for maps, consumed by the Web or Smart Phone Apps, or just be downloaded for analysis. Use it how you want. Associated "metadata" record that describes how the data was collected, how often it is updated, known limitations, etc. This information is stored in the MSB GIS Data Dictionary

			5
Administrative	Aerial Imagery	Cadastral	Environment


Mat-Su Open Data "Applications"

Matanuska-Susitna Borough

Sign In

Applications

Apps provide simple access to information and tools, so that citizens can better understand their community. Click any of the links below to explore the apps.



« »

Mat-Su eCommerce - Buy Online

Property Tax

A convenience fee applies

year.

A convenience fee applies

A convenience fee applies

Sign In

	eCommerce Account Info Shopping Cart Contacts MSB eCommerce Services
	Business
	Business Licenses Bi-Annual Business License
	Emergency Services
	Ambulance Fees pay MSB Ambulance Fees convenience fee applies
	Personal
	Parking Passes Parking for Borough Parks and Trails. Swimming Lessons Register for Swimming Lessons
	Taxes
	Bed Tax Pay your Quarterly Bed Tax Business Inventory Tax Sometimes called Personal Business Called Personal

Anchorage Open Data

Welcome to Anchorage's Open Data Portal

"Making Anchorage an open data city will give Anchorage cutting edge transparency and improve engagement and access to the Municipality." -- Mayor Ethan Berkowitz

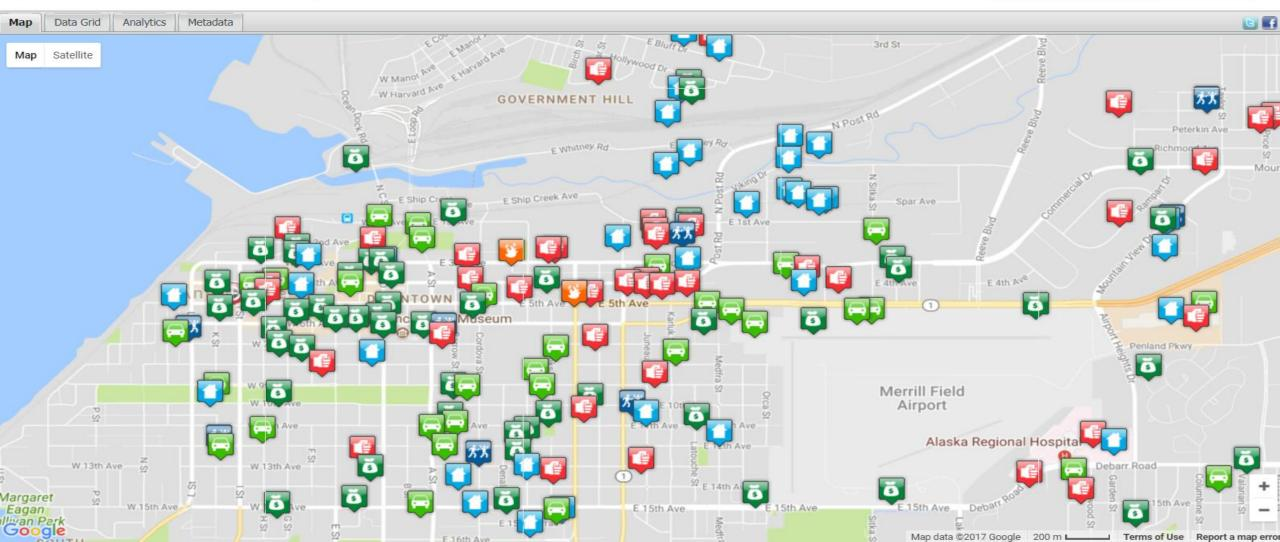


Anchorage Crime Map

Community Crime Map

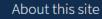
Sign up for crime alerts

Clear Filters



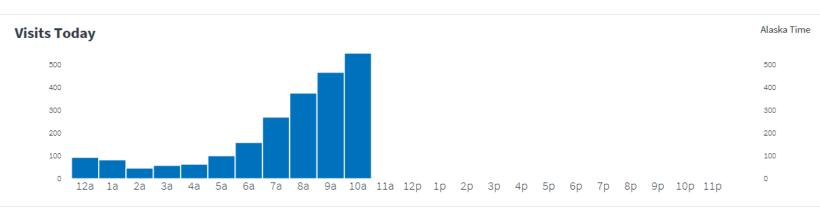
Anchorage Web Monitoring







people on municipal web pages now



Visits in the Past 90 Days

There were **785,298** visits over the past 90 days.

Top Pages

Now	7 Days	30 Days	90 Days	365 Days	
People on a single,	specific page not	w. Download the d	ataset: (CSV) (JSOI	V)	
Library					13
Anchorage, Alasł	ka: The Official	Municipality of	Anchorage, Alas	ska	1
Property Apprais	al				
Animal Control					1
Property Informa	ation Research				ź
Central Transfer	Station				2
Veterans Day 201	.7				2
Route Maps and	Bus Stop Lists				2
Property Informa	ation				ź
analytics.muni.o	rg MOA Web S	Stats			1
Candidates					1
Elections					

- Cities, boroughs, state collects vast amounts of data
- People want easier ways to get information, get services, and better know their community
- Smart Communities implement solutions that integrate data
- Bring together government, business, nonprofits, and the public

Why the Alaska Smart Communities Forum?

Alaska Smart Communities Forum

Started in 2016 as a catalyst for education, partnerships, data exchanges, tools, shared projects and resources to deliver more useful information and tools to citizens, customers, and businesses.



Forum Goals

- Provide useful, integrated information and services
- Reduce duplicate data and tools
- Enable employees to be more efficient and responsive
- Enable communities to create their own Smart Communities
- > Enable citizens to...
 - be more involved in their government
 - be better informed of resources, services and economic opportunities
 - create value-added services

Forum Participants To-Date

- Local Gov't
 - Mat-Su Borough
 - Municipality of Anchorage
 - Palmer, Wasilla, Valdez, Juneau
 - Denali, Fairbanks-North Star
- State Gov't, Affiliates
 - DNR, DCRA, DOT&PF, DOL&WD
 - AEA, Alaska State Troopers
 - Alaska Railroad
- Education
 - Mat-Su School District
 - Anchorage School District
 - UAA, ISER

- Non-Governmental
 - Radio Free Palmer
 - Matsu Visitors & Convention Bureau
 - Red Cross
 - Real estate brokers
 - Home builders
- > Utilities, Telecom
 - MEA, MTA, ACS, GCI
- Fechnology Products, Consulting
 - Esri, Dell, AT&T, Cisco, Gartner
 - Wostmann, RDI, Five Star, eTerra, Deep Forest Security

Forum Participant Survey 2016

Data You Have?

- > Electric service area, expansions
- GIS Imagery
- Facility use, registration
- > Zoning, future land use
- > Transportation systems, services
- Housing availability, accessibility
- Media updates
- Utilities information
- Property data
- > Emergency services data

Data You Want?

- > Utility infrastructure, availability
- Real estate sales
- Subdivision and construction locations
- Roads, ped facilities, ride-share, bus
- Locations for career, tech education
- "Current" GIS imagery, lot dimensions
- > Interactive guide for social, medical
- > Health costs, preventive health srvcs
- > Tourism (trends, repeats, age)
- > Real-time subdivision plats

Accomplishments

- > 13 forums; 30+ organizations
- Knowledge sharing on data, technology, methods, lessons
- > More data available in more ways
- Support statewide GeoPortal and data standards ("portal of portals")
- Initial cooperative efforts:
 - Working Groups on data standards, applications, partnerships
 - Technology partnering agreements

More to do...

- Identify, prioritize data that people want and have
- > Build-out, publish more data
- > Grow partnerships, coordination
- > Engage local groups, companies
- Support...
 - Portal of portals
 - Data standards
 - Authoritative data
 - Data classification
 - Data privacy policy

More info...

MATANUSKA - SUSITNA BOROUGH

Partners Documents Calendar Links Contact

Alaska Smart Communities Forum

Sponsors

Matanuska-Susitna Borough Matanuska Telephone Association ESRI Dell

Participating Organizations

Alaska Communications

Alaska Dept of Labor and Workforce Development

Alaska Dept of Natural Resources

Alaska Dept of Transportation and Public Facilities

Alaska Division of Community and Regional Affairs

Alaska Housing Finance Corporation The Alaska Smart Communities Forum is a program to educate and build cooperation among public and private organizations to better serve citizens with information they can use through partnerships, data exchanges, tools, shared projects and resources. There are four focus areas: Data (identify new data sources, how to use, and share) App Services (integrating, analyzing and visualizing data of interest) Education (what other cities and organizations are doing); and Partnerships (sharing resources/data/investment in projects). The Forum has volunteer Working Groups to lead work in these areas.

What is a Smart Community?

A Smart Community uses data, tools and partnerships to better serve its citizens with information they can use. Cities, boroughs and businesses collect vast amounts of data to operate and deliver services, often independently. They work to improve systems and processes to operate more efficiently, reduce costs, be more responsive, and enable citizens better access to services and to be more engaged with their community. Meanwhile, citizens demand easier ways to get information, get services, and better understand resources in their communities (e.g. parks, trails, facilities, and healthcare). Smart Communities create solutions that bring together data to help meet these needs.



Events (click Calendar for more info)

Alaska Smart Communities Forum	2019-02-12
Alaska Surveying & Mapping Conference	2019-02-12
City Launch - Smart Cities	2019-03-10

Prior Alaska Smart Communities Forum Webcasts

Recent News

What's all the hype about city crowdsourcing? Are Privacy Concerns Halting Smart Cities Indefinitely?

Data sharing and integration: Why it's worth it

Local Data Portals

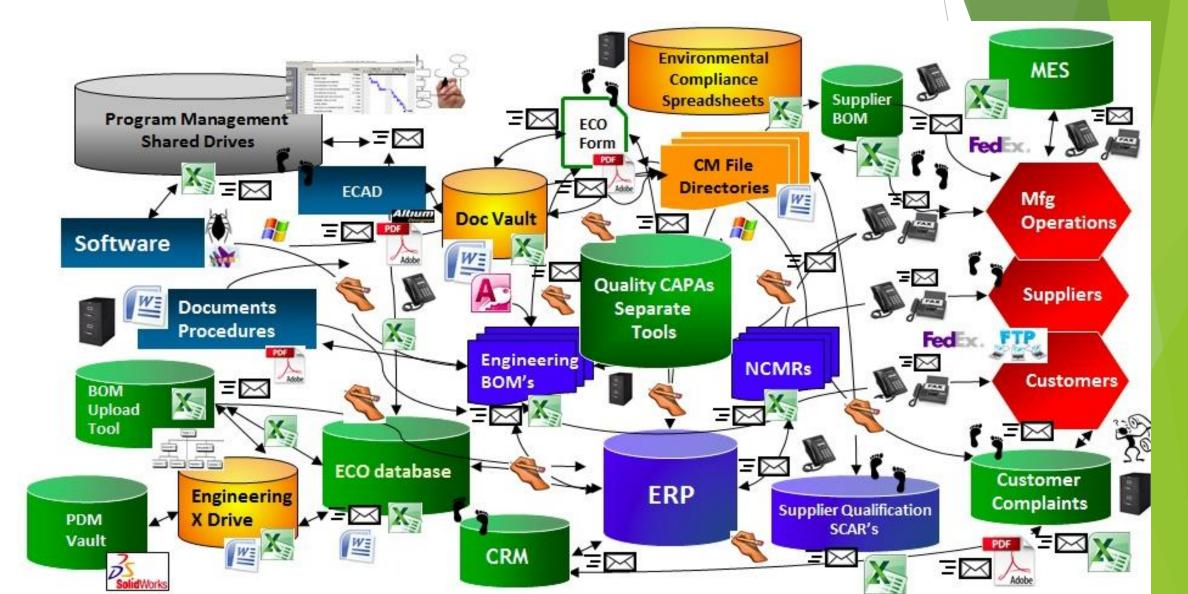
Alaska Statewide Geoportal

Data silos

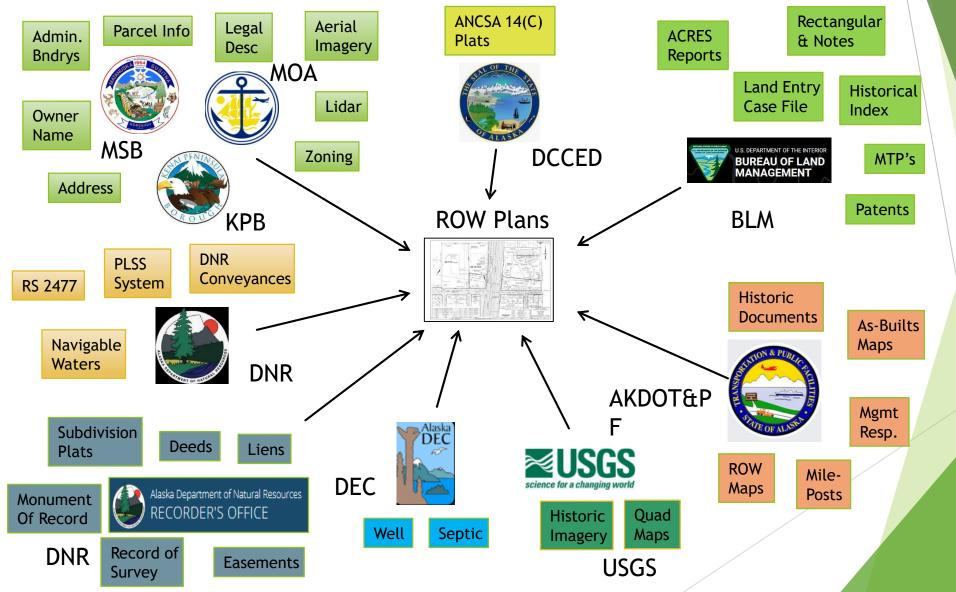
- No common data standards
- Incompatible technologies
- > Opinions on who owns data
- Concerns about sharing data; privacy
- Lack stakeholder participation
- Keeping information relevant
- Sustaining what we build
- Decreasing budgets

Smart Community Challenges

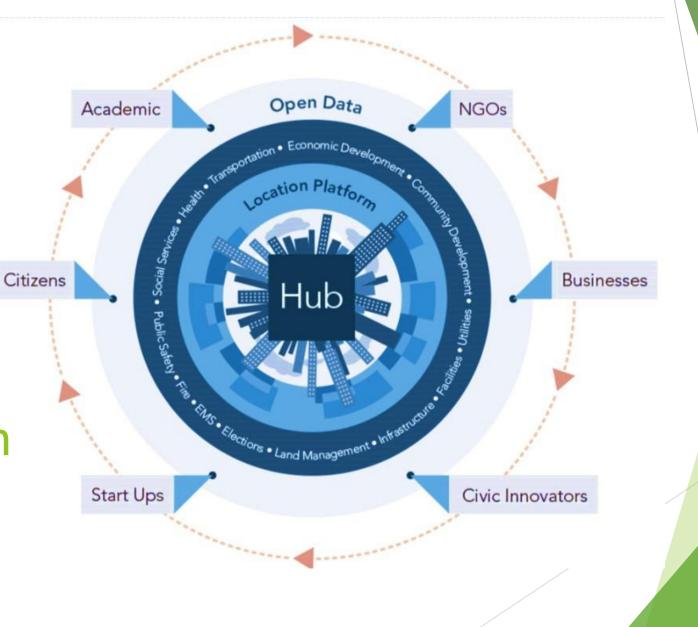
Data Silos, Incompatible Formats, Manual Update



Alaska DOT&PF - ROW Data Project

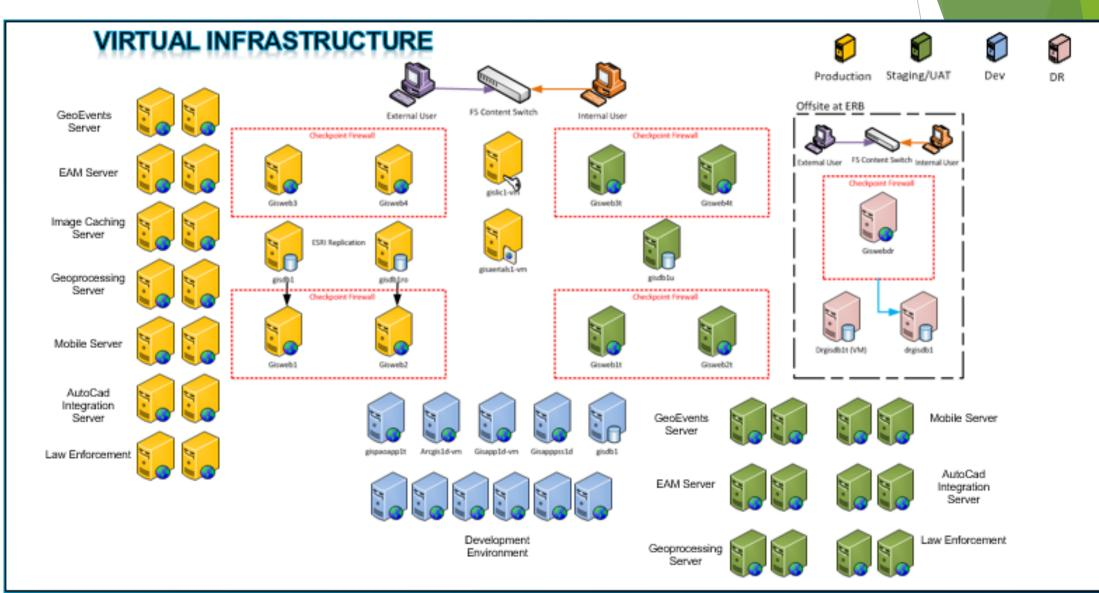


Government as hub for Smart Community Platform and Collaboration



Source: Esri

Making it Easy can be Complex



Responding to Challenges

- Define common data standards and interoperability
- Create partnerships toward common goals/objectives
- Leverage new data methods and technologies
- Support joint projects that benefit multiple cities, agencies
- Continue forums to learn, partner, address concerns

Leverage New Methods and Technologies

- Product advancements in technology and data collection
- > Real-time integration
- Frack and monitor anything
- Smartphones and apps everywhere
- Improvements in Cloud computing
- > Share data online, visualize in 3D

Source: "What It Takes to Be a Smart Community", Esri, June 2015

Public/Private Collaboration - Austin CityUP

Public/private consortium to collaborate and advance digital technologies, data collection, analytics, and modeling



HEALTH & WELLNESS Which neighborhoods have the highest rate of diabetes and is there a community center or clinic available in that neighborhood?



MOBILITY What alternative routes do people take to avoid congestion, and can they be improved with signage and lane markings? Which mode of transportation suits my needs?



SAFETY What is the safest and most well-lit route from the restaurant to the parking garage?



AFFORDABLE HOUSING What community programs are available for economically challenged citizens? Which neighborhoods have transportation and job resources nearby?



WORKFORCE DEVELOPMENT What are the available training opportunities next month sponsored by businesses or technology meet-up groups?



ENVIRONMENT QUALITY How should I prepare for an upcoming weather emergency? What is the air quality today? Is there a noise pollution issue nearby?



ENERGY & SUSTAINABILITY How can I help my company save money by going green? How can technology integrate sustainability into my day-today activities?



CITY SERVICES Which resources would most residents use in the new downtown library?

- > Look at your own operations and customers
- Consider what to make easier for citizens and businesses
- Engage with citizens and businesses on what they want
- Engage exec management and departments on common goals
- > Avoid more data silos/islands (use API's)

Fostering Smart Communities

Contributors to Success

- > Partnerships with cities, agencies
- Understanding GIS as a
 Foundational Enterprise System
- > Data Governance
- > Executive Sponsorship
- Commitment to Best Practices
- Commitment to commercial software with oversight
- Entrepreneurial Attitude

Source: Pinellas County, FL

Lessons from Smart Cities

- > Imagine city as platform
- Start with issues you want to address
- Connect, not re-create data sources
- > More attention to visualized data
- Engage the tech community and citizen groups
- > Build-up analytic capacity, skills
- Empower employees to be responsive and effective
- Engage citizens in providing important services to the public

Source: Pinellas County, FL

Closing Thoughts

- > Prioritize "using" the data
- > Eat the Elephant one-bite-at-a-time
- Engage agencies w/ common needs, customers
- Engage local associations, organizations
- Seek data that is already being published
- Get insights from public records requests
- Use data repository before data warehouse

More information

- Matsu Open Data
- Matsu eCommerce Online
- Muni Open Data
- Muni Geographic Data & Information Center
- Alaska DNR Open Data
- Alaska Smart Community Forum
- Austin CityUP
- Sunlight Foundation
- Code for America
- Bloomberg Philanthropies
- Digital Cities 2016
- Alaska Geospatial Council



Eric Wyatt, IT Director, Matanuska Susitna Borough eric.wyatt@matsugov.us

Brendan Babb, Chief Innovation Officer, Municipality of Anchorage <u>babbbj@muni.org</u>

Tina Miller, Geographic Information Officer, Municipality of Anchorage millercs@muni.org

> Dave Hendricks, State of Alaska, DNR <u>dave.Hendricks@Alaska.gov</u>

Doug Miller, Senior Manager, Wostmann & Associates <u>doug.miller@wostmann.com</u>

Alaska Smart Communities

Alaska Community Innovation Summit June 12, 2019